

Cambridge Assessment International Education

Cambridge International Advanced Subsidiary and Advanced Level

GEOGRAPHY 9696/31

Paper 3 Advanced Physical Geography Options

May/June 2019

INSERT

1 hour 30 minutes

READ THESE INSTRUCTIONS FIRST

This Insert contains all the resources referred to in the questions.




Fig. 1.1 and Fig. 1.2 for Question 1

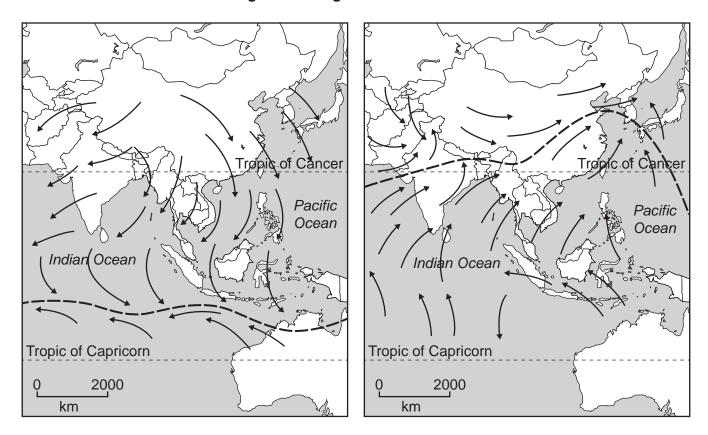


Fig. 1.1 Winter dry monsoon

Fig. 1.2 Summer wet monsoon

Key

— — intertropical convergence zone (ITCZ)

direction of wind

Fig. 4.1 for Question 4



Fig. 7.1 for Question 7

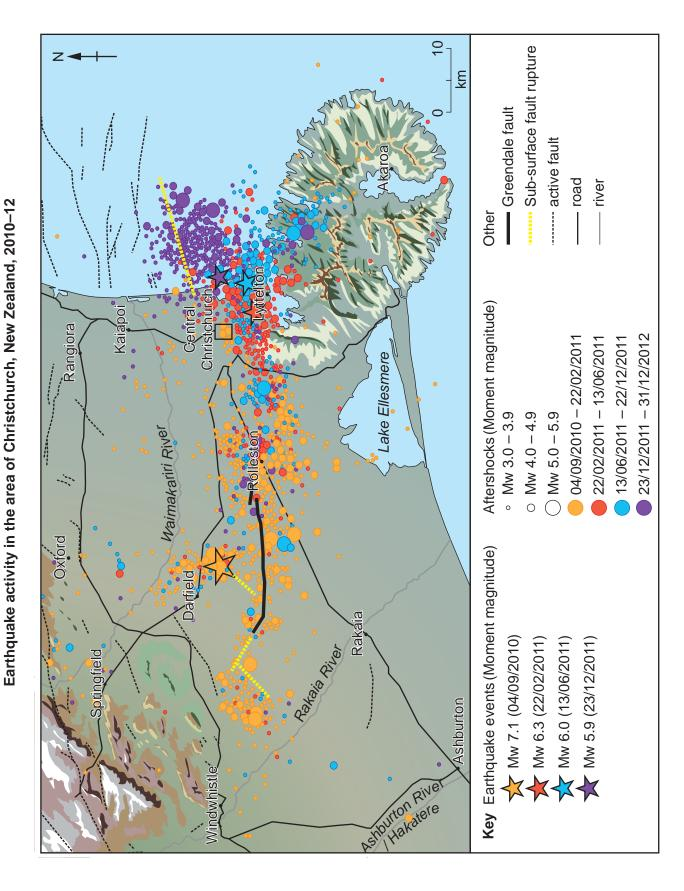


Fig. 10.1 for Question 10

Landforms in Death Valley, USA



6

BLANK PAGE

7

BLANK PAGE

8

BLANK PAGE

Permission to reproduce items where third-party owned material protected by copyright is included has been sought and cleared where possible. Every reasonable effort has been made by the publisher (UCLES) to trace copyright holders, but if any items requiring clearance have unwittingly been included, the publisher will be pleased to make amends at the earliest possible opportunity.

To avoid the issue of disclosure of answer-related information to candidates, all copyright acknowledgements are reproduced online in the Cambridge Assessment International Education Copyright Acknowledgements Booklet. This is produced for each series of examinations and is freely available to download at www.cambridgeinternational.org after the live examination series.

Cambridge Assessment International Education is part of the Cambridge Assessment Group. Cambridge Assessment is the brand name of the University of Cambridge Local Examinations Syndicate (UCLES), which itself is a department of the University of Cambridge.